

drinking beer, eating cheese, and receiving your new skis as much as we do?





Then the VERMONT FREIGHT AND RAIL PLANS matter to you!



Update of Vermont Rail Plan & Vermont Freight Plan

Vermont Town Hall – October 6, 2020

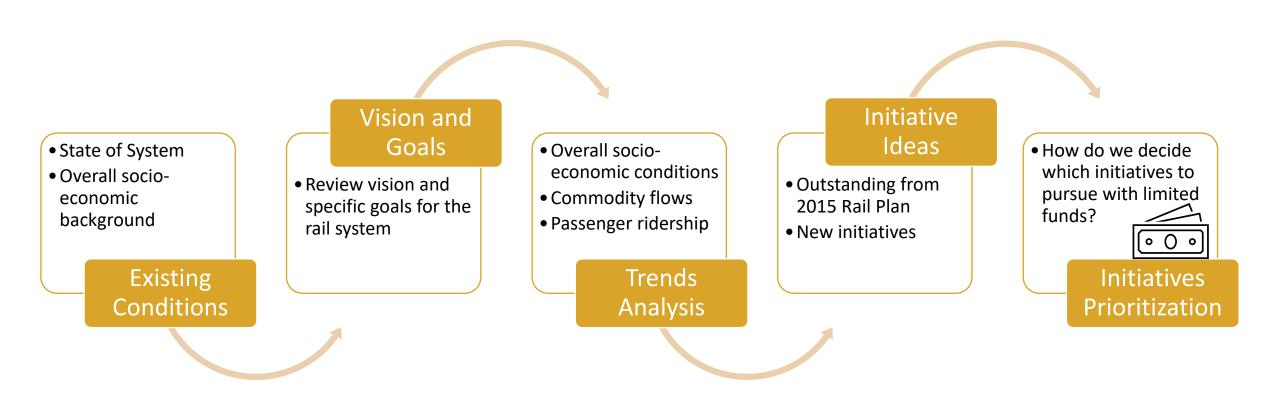


Background & Goals

- Federal Railroad Administration (FRA) requires a State Rail Plan at minimum every 4 years to remain eligible for certain types of rail grants
 - Update of 2015 Rail Plan will include Freight/Intercity passenger rail service

- Federal Highway Administration (FHWA) requires a State Freight Plan every 5 years in order to obligate Freight Formula funds
 - Update of 2012 Freight Plan will cover all modes: rail, highway, air, & water

Rail Plan Elements



Initiatives can be projects, but also new computer systems, signal updates, improved coordination, etc. that increase efficiency.

These operational and administrative efforts are particularly important given limited funding.

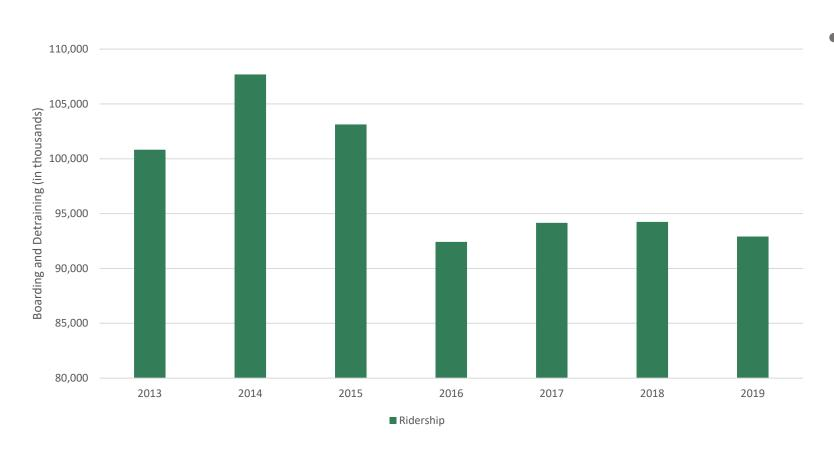


Passenger Rail Trends





Passenger Rail Ridership



- Overall decline in VT Amtrak ridership since FY2013
 - Ridership has steadily risen in NY and MA over the same time.
 - NH growing ridership since a low in 2015

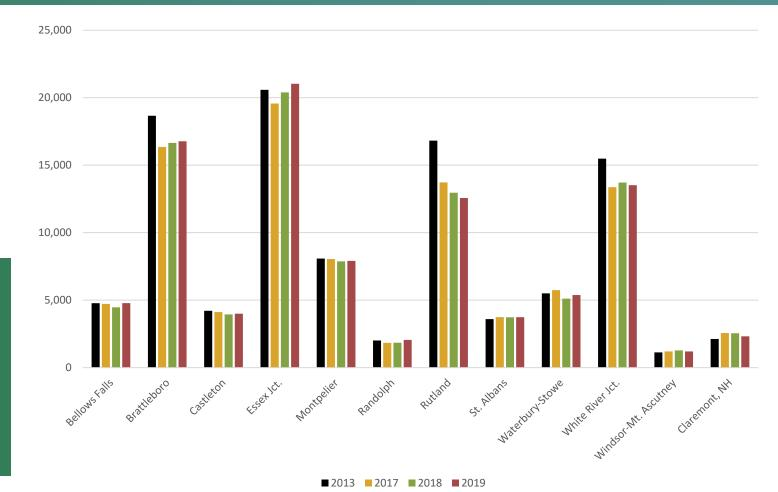


Passenger Rail Ridership by Station

- Essex Junction, Brattleboro, Rutland, and White River Junction = 67% of VT ridership
 - Ridership at Brattleboro, Rutland, and White River Junction are down since 2013

Top 3 city pairs by ridership and revenue

- Rutland NYC
- 2) Brattleboro NYC
- Essex Junction NYC



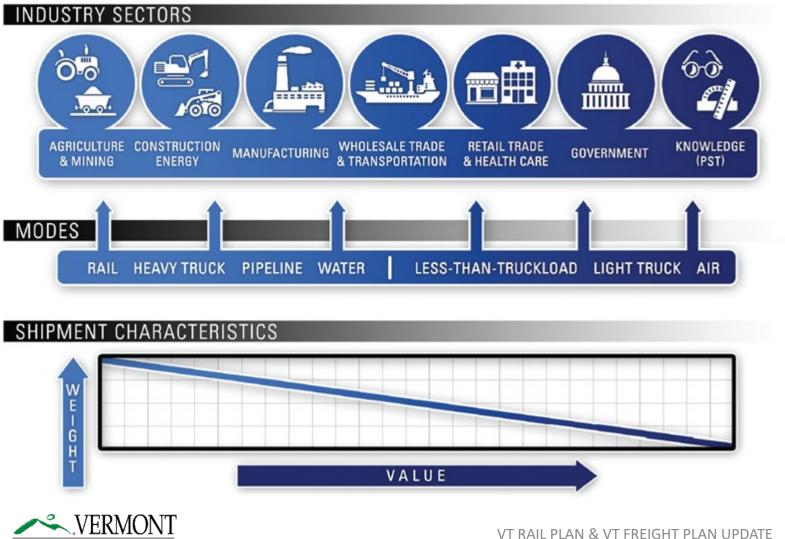


Freight Rail Trends

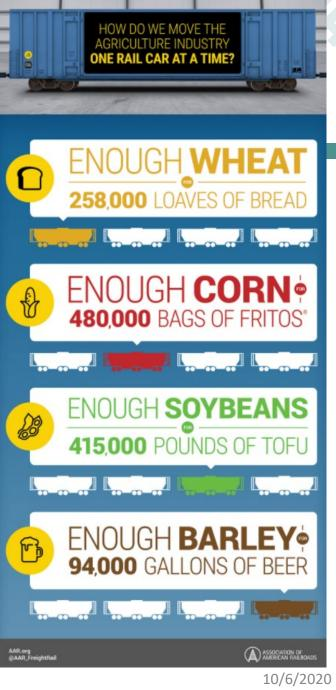




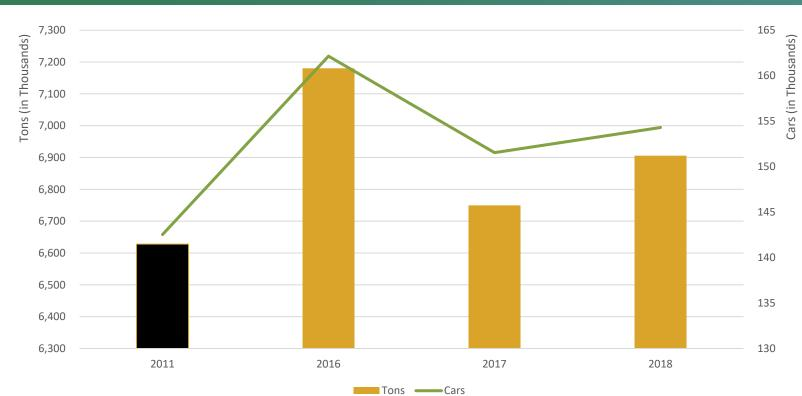
Why Does Freight Rail Matter?



AGENCY OF TRANSPORTATION



Freight Rail Overview

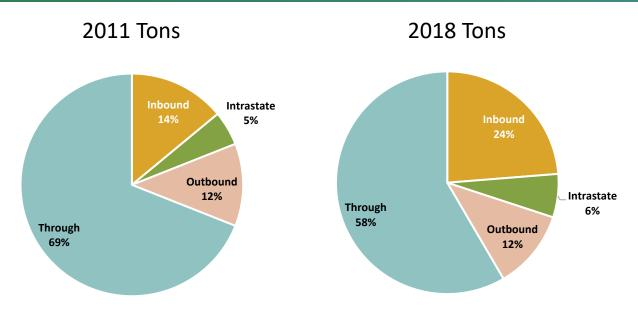




- 4% growth in tons, 8% growth in carloads since 2011
 - Data not available 2012-2015 (STB Confidential Waybill Sample)



Freight Rail By Direction



New York (inbound) & Maine (outbound) are top trading partners





Freight Rail **Trading Partners**

- Vermont is linked worldwide by short line railroads and then Class I rail networks.
- Tonnage inbound to Vermont increased from 14% in 2011 to 24% in 2018.

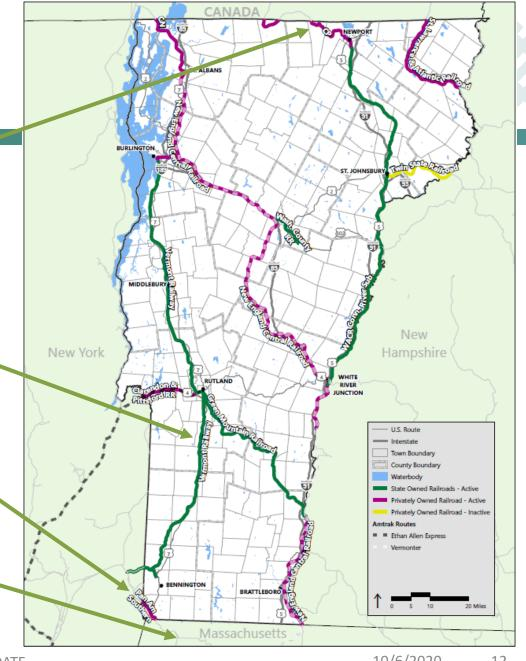


Note: Map only shows inbound and outbound rail freight movements. Another 4 million tons (58% of total) moved through Vermont by rail in 2018




Notable System Changes & Initiatives

- Central Maine & Quebec acquired by Canadian Pacific
- Work on Western Corridor rail bridges (Hoosick Junction to Rutland) – 2018 BUILD Grant
- Pending sale of Pan Am Railways
- Hoosac Tunnel Closure
 - February early April 2020
 - Re-route possible because of resilient freight rail network



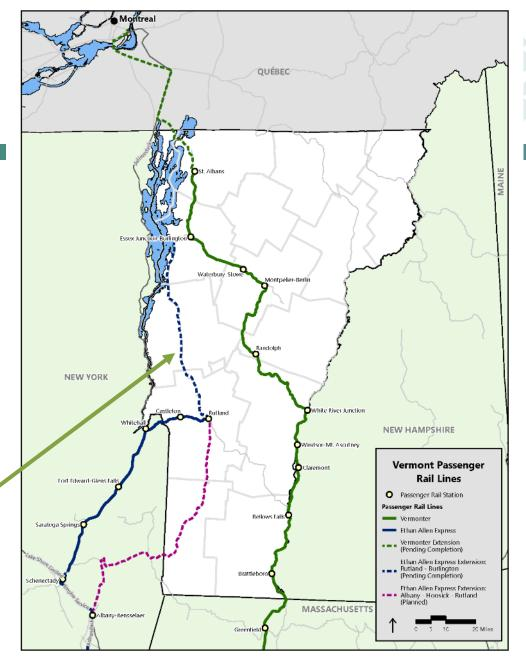


Notable System Changes & Initiatives



- Middlebury Tunnel
- Extension of Ethan Allen Express to Burlington
 2021





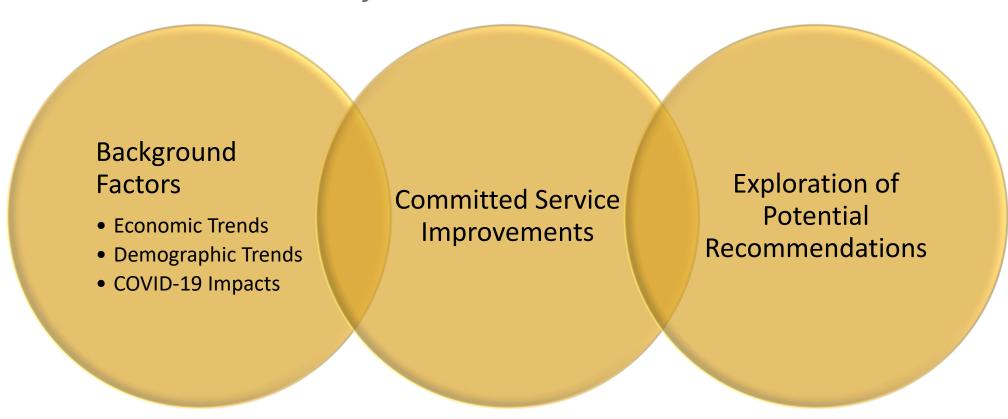
Next Steps





Passenger Rail Forecasting

• Forecast Horizon: 20 years





Online Web Map

Update of Vermont Rail Plan and Vermont Freight Plan

About

Add New Idea / Issue

User Input

- Link: http://bit.ly/VTFreightRailMap
- Purpose:
 - Collect stakeholder input on issues and potential initiatives
 - Provide valuable information
- What would be of most interest to stakeholders?
 - Rail-related initiatives and status
 - Vertical clearance issues
 - Transload locations
 - Amtrak station ADA features
 - Freight-related employment data
 - Other?



Share your feedback!

See existing conditions using the layers button () on the top left of the map.

Add a note, including the location, and drop a pin on the map below (optional). You may also upload a photo to illustrate your input. If you have a general comment or question about the planning process, scroll down.

What is the issue or idea?

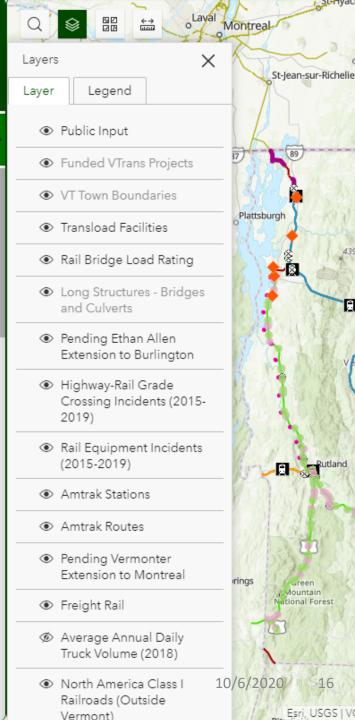
(e.g. an issue with a section of rail line, rail crossing, rail passenger issue, or a freight issue for another mode of travel)

Please describe the route or location:

(e.g. a rail facility, road section that crosses a rail line, intermodal site, rail passenger station, or truck movement issue)


VT RAIL PLAN & VT FREIGHT PLAN UPDATE

Mark it on the map:



Discussion

AGENCY OF TRANSPORTATION



Discussion Questions

What is the biggest challenge you face using the passenger rail system in Vermont?

What are the biggest challenges to moving more freight by rail in Vermont?

What NON-RAIL strategies could Vermont use to help improve rail use in the State (both passenger and freight)?

*Land use/zoning changes

*Highway connections

*Transit connections

*Advertising/marketing





Additional Information





Vermont Rail Plan Schedule

Vermont Rail Plan



Legend

- Indicated work is underway, progress toward a task deliverable
- Outreach activity
- Rail plan deliverable



Additional Information

- For more information on the rail and freight plans including
 - Newsletters
 - Data Trends Summary
 - Draft Existing Conditions Technical Memo
 - Online map with information and stakeholder feedback tool
 - Recording of full presentation and slides
- Rail Plan: https://vtrans.vermont.gov/rail/reports
- Freight Plan: https://vtrans.vermont.gov/planning/freight



Thank You

For more information on the Vermont Rail Plan Update, visit vtrans.vermont.gov/rail/reports or contact Zoe Neaderland at Zoe.Neaderland@vermont.gov or (802) 793-2778.

For more information on the Vermont Freight Plan Update, visit vtrans.vermont.gov/planning/freight or contact Dave Pelletier at Dave.Pelletier@vermont.gov or (802) 595-9675.

